A SHORT HISTORY OF WATERHATCH FARM 1868 – 2018

CELEBRATING 150 YEARS OF BROUN FAMILY OWNERSHIP



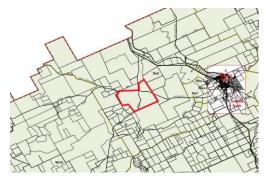
Βy

ROBERT ATKINS

AUGUST 2018

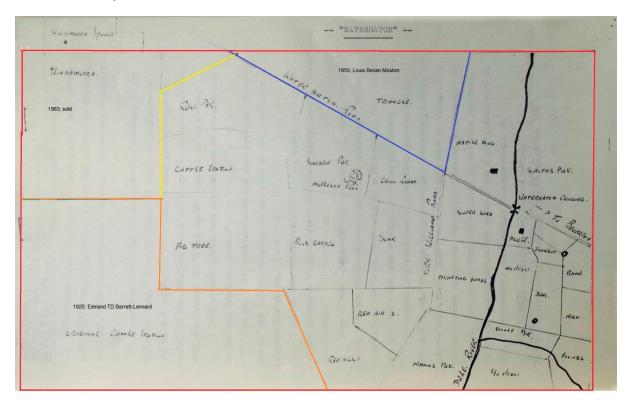
Foreword

Waterhatch is a 959.1 hectare (2,370 acre) mixed crop, sheep and cattle farm situated approximately 10 Km west of the Avon Valley town of Beverley Western Australia. It straddles the cross roads of Waterhatch-West Talbot Road and the York-Williams Road.



Waterhatch located approximately 10 Km west of the town of Beverley

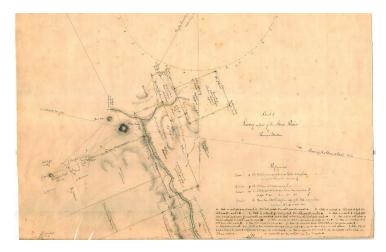
The property has been in the ownership of the Broun family for 150 years. It has had five owners, that is title holders, comprising James William Broun and his descendants. Over this time three blocks were sold reducing the size of the farm to what it is today.



Waterhatch paddock plan, believed to have been drawn by Owen Broun showing the three blocks sold

The History of *Waterhatch* Farm

The first recorded land owner was John Bateman of Fremantle who had a grant Avon Location I of 4,600 acres which he named *Waterhatch*. It would appear that Bateman never occupied the property and the location duties were first carried out by Thomas Bailey and later by Thomas' son Arthur.¹



Part of the survey of the Avon River locations by Thomas Watson showing Waterhatch

James William Broun purchased nearby Avondale Park in 1859 from Lionel and William Samson² and nine years later; purchased Avon Location I, (4,600 acres more or less) *Waterhatch* at auction in Fremantle on 25th August 1868 and entered into a Memorial of Indenture with auctioneers Lionel and Michael Samson to pay 695 pounds on 3rd October 1868. James leased *Waterhatch* to his brother Charles Frederic Broun who farmed it for almost 30 years³ (circa 1898).

In 1903 Frank Tyndall Broun (son of James William) leased *Waterhatch* from his stepmother (Executrix of JW Broun's estate)⁴. He became the sole proprietor on 2 July 1913 of 4,502 acres.



Plan from 1913 Title

Frank Broun had managers on *Waterhatch* during much of his time as a Member of Parliament $(1911 - 1924)^5$. Frank Broun's son William Owen Tyndall Broun, always known as Owen, returned from boarding school at the end of 1923 and started farming at *Waterhatch* on 4 February 1924⁶.



Frank Broun butchering a pig

Approximately 1,144 acres were sold to Edmund Thomas Dacre Barrett-Lennard reducing *Waterhatch* to just over 3,358 acres on 22 October 1925, (lots 1 and 2; transaction 902/181).



Siblings; Marmie, Emily and Owen Broun


Owen recalls: on 22 March 1929 "a terrific storm at night, fences washed away, hail stones inches thick in the paddocks". About 1929 my father Frank Broun bought a property called *Beaming Hill* and my brother Marmie (Frank Marmion Tyndall Broun) left *Waterhatch* and went to work on it. Sister Emmie (Emily Annie Broun) went to *Beaming Hill* to cook for him.⁷



Waterhatch (clay brick) homestead circa 1920

On the death of his father in 1930 Owen Broun inherited *Waterhatch*⁸. The property was fully transferred to Owen on 5 June 1947.

On 30 November 1939 a willy-willy partially destroyed the old *Waterhatch* house made from clay bricks (on the property). The new house was built with cement bricks. ⁹



Waterhatch homestead made from cement bricks

Owen enlisted in the AIF on 14 January 1942 and served overseas from September 1942 to February 1944. During this period Owen's brother Marmie and his family lived at *Waterhatch* and managed the farm. Marmie's daughter Delia recalls there were two Italian prisoners of war (POW) assigned to Waterhatch to help on the farm. They lived in one of the shearer's huts. Conditions were harsh during the war years due to

drought. The family ate a lot of kangaroo. Sheep were hand fed when there was no pasture¹⁰.

Owen was discharged from the AIF on 27 January 1945¹¹. On Owen's return to *Waterhatch*, Marmie and family moved to the family home the *Hedge* in Beverley¹².

A 238-acre portion was sold to Louis Bevan Moulton on 29 March 1950 further reducing *Waterhatch* to 3,120 acres.

In August 1962 Richard Tyndall Broun took over *Waterhatch* from his brother Owen¹³. Owen Broun transferred 2400 (actually 2,370) acres of *Waterhatch* to Richard Broun on 20 March 1963, the balance of 1100 (actually 750) acres was sold to Keith Barrett-Lennard¹⁴.

The *Waterhatch* farm house was destroyed by fire on Sunday 16 October 1966 while the family was at the Dale for a cricket match¹⁵.



The house after the fire

The third *Waterhatch* farm house was built in 1968. It was a very dry year in 1969 with crops failing and only just enough grain being harvested for seed. Grain & hay needed to be purchased to feed the sheep & cattle¹⁶.



The current house built in 1968



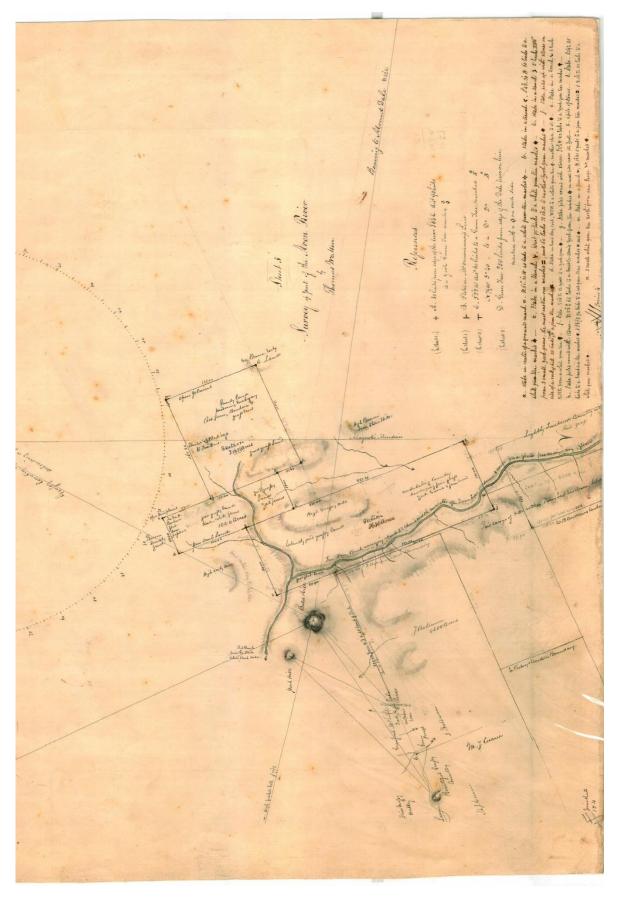
Paul and Richard "Dick" Broun

The rest of this story is the current era starting with Paul Richard Tyndall Broun (son of Richard Broun) on 20 November 1971 when he came home from boarding school and started working on the farm. Paul Broun took over from his father on 1 July 1986. Three years later in April 1989 Paul's parents Richard & Thelma moved off the farm to retire in Beverley. On 11 January 1992 Paul married Annette Friebel and Annette joined him to live on the farm. *Waterhatch*, now a 2,370 acre farm, was transferred to Paul Broun on 7 July 1999¹⁷.



Annette Broun Shearing shed and old stables (2017)





Sheet 3 Survey of Part of Avon River by Thomas Walton¹⁸

Remoreal of an Indentare made the third day 2609 October in the year of And love Thousand eight hundred and Listgeight Between Gionel Samson 5.1.69 and michael Clamson of Fremanthe in the Colony 11. apr of Western Australia auctioneers of the one part and armes William Brown of avondale Jack near York in the said leolong Sheep Farmer of the part Whereby in convideration of Six huma and nine to five pounds paid by the vaid Some William Brown to the said Lionel Samson and Michael Vandor They the said Leonel Vandor and hickael Samson by writic and in exercise of the Truste for Sale contained in the said therein in part sected Indenture of convegance Did Grant and enveg unto the said Sumes William Brown his heirs and arright for ever All that prece & parcel of hand situate und being in the avon distaict in the said yluon Colony containing Four thousand six hundred acres more or less and marked and distinguished in the maps and Books of the Surveyor Generals (at Guon Socation I and bounded on the Month Car by the South West boundary of avon Socation K the same being a South South East hive all the bearing then given being magnetie or Thereabouts measuring in length about one hundred and fifty six chains thirty links from centre of a squared and pointed port in the of a cross trench of duy in the ground on South & boundary of location on about two chains thirty hicks bast Rorth Cast from last own of Dale River abreast of it said South South hast line terminate at a squared and pointed post in a trench of on the horth West boundary of docation 1014 bo on the South Bust by a West South West line hundred and timely chains sevents five links in length

Ving Through a and and French Qat corner nating hundres ke begoid it at a squared 11/ 200 French & on the Rorth Bar Location how on the South West by hundred and fifth dix chains ten links of las 1 horth bast boundary extending houth houth le inating Westward at a squared and pointed It in a hench & and on the lost west to not horth East line about two hundred and n chains fourteen links in length passing the atrench at Vouth ared and pounted post in of Location on aforegaid and terminating the from bast Seve chams. horth East at the post herein before first described at the commencement of the horth Gast boundary the and the said Indenture as to the execution thereof by the sand Geonel Samson and michael Tamson is atested by George walpole Lake of Buth , Scheitor - The said Land was sold at Anchivin on the 25th day of august 1568 by the bindors at Tremante es ence of Regt of Deito

A Memorial recording the purchase of Avon Location I by James William Broun 3 October 1868¹⁹

Memorial 2609 (Book VI) 3 October 1868

A Memorial of an Indenture made the third day of October in the year of Our Lord one thousand eight hundred and sixty eight Between Lionel Samson and Michael Samson of Fremantle in the Colony of Western Australia auctioneers of the one part and James William Broun of Avondale Park near York in the said Colony sheep farmer of the other part Whereby in consideration of Six hundred and ninety five pounds paid by the said James William Broun to the said Lionel Samson and Michael Samson they the said Lionel Samson and Michael Samson by virtue and in exercise of the Trust for Sale contained in the said therein in part recited Indenture of Conveyance Did grant and convey unto the said James William Broun his heirs and assigns for ever All that piece or parcel of land situated and being in the Avon district in the said Colony containing Four thousand six hundred acres more or less and marked and distinguished in the maps and books of the Surveyor Generals Office as Avon Location l and bounded on the North East by the South West boundary of Avon Location K the same being a South South East line all the bearings here given being magnetic or thereabouts measuring in length about one hundred and fifty six chains thirty links from centre of a squared and pointed post in the angle of a cross trench [] dug in the ground on South East boundary of Location m about two chains thirty five links East North East from last run of Dale River abreast of it said South South East line terminating at a squared and pointed post in a trench [] on the North West boundary of Location No 14 bounded on the South East by a West South West line about two hundred and ninety chains seventy five links in length

passing through a partially squared and pointed post in a trench [] at West corner of Location 14 aforesaid and terminating about one hundred and fifty chains twelve links beyond it at a squared and pointed post in a trench [] on the North East boundary of location No 21 on the <u>South West</u> by about one hundred and fifty six chains ten links of said North East boundary extending North North West and terminating Westward at a squared and pointed post in a trench [] and on the <u>North West</u> by an East North East line about two hundred and ninety one chains fourteen links in length passing through a squared and pointed post in a trench at South corner of Location m aforesaid and terminating about Seventy one chains fifty five links from East North East at the post herein before first described at the commencement of the North East boundary the and the said Indenture as to the execution thereof by the said Lionel Samson and Michael Samson is attested by George Walpole Leake of Perth, Solicitor – The said Land was sold at auction on the 25th day of August 1868 by the vendors at Fremantle.

P Mc Knight (Reg of Deeds)

GW Leake (Perth)

Transcript of Memorial 3 October 186820

- ⁴ Atkins, P.W. Biographical Index, unpublished
- ⁵ Typescript note concerning Life and Times of Owen Broun, written by Thelma Broun, July 1978,
- Robert Atkins Personal Archives
- 6 Ibid
- 7 Ibid
- ⁸ Ibid

⁹ Beverley Times (1 December 1939) TROVE, National Library of Australia

¹⁰ Delia Broun; 29/04/2018 letter to Paul Broun.

¹¹ Broun WOT, Personnel Dossiers, National Archives of Australia

¹² McLaren, G. and Cooper, W. (2002) Beverley Our journey through time A History of the Shire of Beverley. Shire of Beverley Vincent Street Beverley Western Australia

¹³ Beverley Times (24 August 1962) TROVE, National Library of Australia

- ¹⁴ 1962, Beverley Times TROVE The Beverley Times (WA: 1905 1977) 24 August 1962
- ¹⁵ Beverley Times (21 October 1966) TROVE, National Library of Australia
- ¹⁶ Annette and Paul Broun (26/02/2018) email
- 17 Ibid
- ¹⁸ State Records Office if Western Australia

¹⁹ Ibid

²⁰ Transcribed by Robert Atkins

¹ McLaren, G. and Cooper, W. (2002) Beverley Our journey through time A History of the Shire of Beverley. Shire of Beverley Vincent Street Beverley Western Australia

² Ibid ³ Ibid